HOLLY HILLS WATER AND SANITATION DISTRICT

W2 Engineers, LLC 19255 West 84th Place Arvada, Colorado 80007

SHEET INDEX

C0.1 ARAPAHOE COUNTY GENERAL NOTES C0.2 **GENERAL NOTES 1** C0.3 **GENERAL NOTES 2** VICINITY MAP C_{0.4} C1.0 MH 63 TO MH 62, 30' TO 40' SECTION C2.0 MH 103 TO MH 95, 0' TO 25' SECTION C3.0 MH 89 TO MH 90, 287.6' SECTION

MH 67 TO MH 68, 191.4' SECTION

C5.0 **DETAILS**

C4.0

C6.0 ARAPAHOE COUNTY DETAIL ULPR-1 C6.1 ARAPAHOE COUNTY DETAIL ULPR-2

C6.2 ARAPAHOE COUNTY TRENCH PATCHING DETAIL

2022 SANITARY SEWER REPAIRS

HOLLY HILLS WATER AND SANITATION DISTRICT DENVER, COLORADO

STATUS: 100% DATE: 21 FEB 2022 BY: WAR

2022 SANITARY SEWER

SHEET NUMBER

ARAPAHOE COUNTY CASE NO. EE22-###

DEPARTMENT OF PUBLIC WORKS AND DEVELOPMENT APPROVAL BLOCK

ARAPHOE COUNTY GENERAL NOTES

- The County Engineer Stamp and Signature affixed to this document indicates the Department of Public Works and Development has reviewed the document and found it in general conformance with the Arapahoe County Subdivision Regulations or approved variances to those regulations. The County Engineer, through approval of this document, assumes no responsibility, other than stated above, for the completeness and/or accuracy of these documents. The owner and engineer understand that it is the policy and practice of Arapahoe County not to accept liability for facilities designed by others. The responsibility for the engineering adequacy of the facilities depicted in this document lies solely with the Registered Professional Engineer whose stamp and signature are affixed to this document.
- 2. All roadway construction shall conform to the Arapahoe County Infrastructure Design and Construction Standards.
- All materials and workmanship shall be subject to inspection by the Arapahoe County
 Department of Public Works and Development. The County reserves the right to
 accept or reject any such materials and workmanship that does not conform to its
 standards and specifications.
- 4. The contractor shall notify the Arapahoe County Department of Public Works and Development Inspection Section at 720-874-6500, a minimum of 48 hours and a maximum of 96 hours prior to starting construction.
- 5. The contractor shall verify the location of existing utilities prior to actual construction. For information contact the Denver Inter-Utility Group at 303-534-6700, or at 1-800-922-1987.
- 6. The contractor shall have one (1) signed copy of the plans (approved by the Department of Public Works and Development) and one (1) copy of the Infrastructure Design and Construction Standards at the job site at all times.
- 7. A plan for traffic control during construction shall be submitted to Arapahoe County for approval with the permit application. A Street Cut and Right of Way Use Permit or Public Improvement Construction Permit will not be issued without an approved traffic control plan for traffic control during construction.
- 8. These construction plans shall be considered valid for a period of two (2) years from the date of County acceptance, after which time these plans shall be void and will be subject to additional review and acceptance by Arapahoe County.
- 9. Contractor shall notify the Arapahoe County Engineering Inspection Section when working outside of the public right-of-way on a facility, which will be conveyed to the County, Urban Drainage and Flood Control District, or other special district for maintenance (storm sewer, energy dissipaters, detention pond outlet structures, or other drainage infrastructure). Failure to notify the Engineering Inspection Section to allow for inspection of this construction may result in non-acceptance of the facilities by the County.



W2 Engineers, LLC 19255 West 84th Place Arvada, Colorado 8000

2022 SANITARY SEWER REPAIRS HOLLY HILLS WATER AND SANITATION DISTRICT

DENVER, COLORADO

STATUS: 100% DATE: 21 FEB 2022 BY: WAR

ARAPAHOE COUNTY

SHEET NUMBER

C_{0.1}

NOTES:

- 1. CONTRACTOR SHALL COORDINATE ALL WORK WITH OWNER, INCLUDING PERMITTING, PROPOSED SCHEDULE, CHANGES IN WORK, EMERGENCIES, AND OTHER ASPECTS RELATED TO THE PROJECT.
- W2 Engineers, LLC 19255 West 84th Place Ayada, Colorado 80007
- 2. ALL WORK SHALL CONFORM TO CITY AND COUNTY OF DENVER OR ARAPAHOE COUNTY CODES PER LOCATION, AND OTHER REFERENCED AND APPLICABLE CODES.
- 3. CONTRACTOR SHALL AT THEIR EXPENSE OBTAIN ALL NECESSARY LICENSES, PERMITS, BONDS, ETC. WHICH ARE NECESSARY TO PERFORM THE PROPOSED WORK, INCLUDING BUT NOT LIMITED TO BUILDING PERMITS, RIGHT OF WAY PERMITS, TRAFFIC CONTROL PERMITS, GROUNDWATER DISCHARGE PERMITS, STORMWATER DISCHARGE PERMITS, ETC. OWNER WILL PAY FOR PERMIT FEES ONLY.
- 4. CONTRACTOR SHALL BE RESPONSIBLE FOR SAFETY AND SECURITY OF THE SITE AND COMPLETING ALL WORK IN COMPLIANCE WITH OSHA REQUIREMENTS.
- 5. CONTRACTOR SHALL PERFORM CONSTRUCTION SURVEYING AND VERIFY EXISTING ELEVATIONS AND PROPOSED COLLECTION SYSTEM ELEVATIONS. CONTRACTOR SHALL NOTIFY OWNER OF ANY DISCREPANCIES PRIOR TO PROCEEDING WITH ANY WORK.
- 6. CONTRACTOR SHALL LOCATE ALL UTILITIES IN THE WORK AREA UTILIZING COLORADO 811 (VIA 811 OR COLORADO811.ORG), OWNER'S STAFF, AND PRIVATE UTILITY LOCATE SERVICES AS REQUIRED. CONTRACTOR SHALL POTHOLE UTILITY CROSSINGS (INCLUDING SERVICE LINES) AND THOSE ADJACENT AND WITHIN 10 FEET OF THE EDGE OF TRENCH. CONTRACTOR SHALL BE FULLY AND SOLELY RESPONSIBLE FOR ANY AND ALL DAMAGES AND COSTS INCURRED TO REPAIR AND RESTORE UTILITIES DAMAGED IN CONJUNCTION WITH THEIR WORK ON THE PROJECT. LOCATION OF UTILITIES ON CONSTRUCTION DRAWINGS ARE APPROXIMATE AND SHOULD NOT BE RELIED UPON.
- 7. CONTRACTOR SHALL BE RESPONSIBLE FOR NOTIFYING THE OWNER, ENGINEER, REGULATORY AGENCIES/AUTHORITIES, AND OTHER RELEVANT PARTIES AT LEAST 48 HOURS IN ADVANCE OF ANY WORK REQUIRING OBSERVATIONS, INSPECTIONS, APPROVALS, OR OTHER NOTIFICATION, AND SHALL NOT PROCEED UNTIL THE APPROPRIATE RESPONSE IS RECEIVED.
- 8. CONTRACTOR SHALL BE RESPONSIBLE FOR DESIGN AND IMPLEMENTATION OF A BYPASS PUMPING PLAN AND SYSTEM. WASTEWATER SHALL NOT BE ALLOWED TO LEAK OR SPILL ABOVE GRADE, AND ALL WASTEWATER SHALL BE DIRECTED THROUGH ADJACENT SANITARY SEWER MANHOLES AND PIPING.
- 9. CONTRACTOR SHALL EMPLOY APPROPRIATE TRAFFIC CONTROL SIGNAGE, BARRICADES, AND PERSONNEL MEETING MUTCD STANDARDS AND AS NEEDED TO ENSURE PUBLIC SAFETY AND A SAFE WORKING ENVIRONMENT. TRAFFIC CONTROL SHALL BE COORDINATED WITH ARAPAHOE COUNTY AND THE CITY AND COUNTY OF DENVER. TRAFFIC CONTROL PLANS ARE PROVIDED AS RECOMMENDATION ONLY. POSTING OF "NO PARKING" SIGNS ONE WEEK PRIOR TO WORK IS RECOMMENDED FOR ALL LOCATIONS.
- 10. CONTRACTOR SHALL PROVIDE ALL AFFECTED RESIDENTS WITH 48 HOURS ADVANCED NOTICE OF WORK ON THEIR STREET AND POTENTIAL LIMITATIONS ON ACCESS. ALL DRIVEWAY ACCESS SHALL BE RESTORED OUTSIDE OF WORKING HOURS.
- 11. CONTRACTOR SHALL RECONNECT OR RESTORE ALL EXISTING SERVICE LINES.
- 12. CONTRACTOR SHALL MAINTAIN AN ONSITE COPY OF THE CONSTRUCTION DRAWINGS, SPECIFICATIONS, STANDARDS, AND OTHER CONTRACT DOCUMENTS.
- 13. CONTRACTOR SHALL MAINTAIN A SET OF RECORD DRAWINGS, NOTING DISCREPANCIES FROM CONSTRUCTION DRAWINGS, AND PROVIDE TO OWNER AT THE END OF THE PROJECT.
- 14. CONTRACTOR SHALL WARRANT ALL WORK TO BE FREE FROM DEFECTS IN WORKMANSHIP AND MATERIALS FOR A PERIOD OF ONE (1) YEAR FROM THE DATE OF ACCEPTANCE BY THE OWNER.

ARAPAHOE COUNTY CASE NO. EE22-###

2022 SANITARY SEWER REPAIF HOLLY HILLS WATER AND SANITATION DISTRICT

DENVER, COLORADO

STATUS: 100% DATE: 21 FEB 2022 BY: WAR

GENERAL NOTES 1

SHEET NUMBER

C0.2

SPECIFICATIONS:

- 1. SANITARY SEWER PIPE SHALL CONFORM TO ASTM D3034 SDR35 PVC. BELLS SHALL POINT UPHILL. REPAIR SECTIONS SHALL MATCH EXISTING INVERTS AT BOTH ENDS AND SLOPE EVENLY BETWEEN.
- 2. SERVICE CONNECTIONS SHALL UTILIZE PREFABRICATED SDR35 PVC 45° WYE (GASKETED) ORIENTED AT 30° ABOVE HORIZONTAL.
- 3. COUPLINGS SHALL BE FERNCO STRONGBACK COUPLING OR APPROVED EQUAL. COUPLINGS SHALL BE SUPPORTED BY A CONCRETE CRADLE (SEE SHEET C4.0).
- 4. PIPE BEDDING MATERIAL SHALL BE SQUEEGEE OR WELL GRADED SAND ($\frac{3}{8}$ " MINUS).
- 5. TRACER WIRE SHALL BE SOLID COPPER 12 AWG WITH GREEN INSULATION.
- 6. STANDARD DETAILS FOR TRENCHES AND MANHOLES ARE ON SHEET C3.0.
- 7. MANHOLES SHALL COMPLY WITH ASTM C478 SPECIFICATIONS AND MEET HS-20 LOADING.
- 8. GRANULAR BEDDING MATERIAL SHALL CONFORM TO ASTM D448 SIZE NUMBER 67.
- 9. NON-SHRINK GROUT SHALL CONFORM TO ASTM C1107.
- 10. ASPHALT PATCHING AND PAVING SHALL CONFORM TO CITY AND COUNTY OF DENVER OR ARAPAHOE COUNTY REQUIREMENTS. TEE PATCH REQUIRED. MATCH EXISTING ASPHALT THICKNESS PLUS 1 INCH (INCLUDING POTHOLE REPAIRS).
- 11.CURED-IN-PLACE PIPE REPAIRS SHALL COMPLY WITH SECTION 330130.80.

TESTING:

- 1. CONDUCT COMPACTION TESTING AT A MINIMUM OF THREE (3) DEPTHS PER REPAIR LOCATION WHERE EXCAVATION AND BACKFILLING OCCURS. LOCATIONS SHALL BE REPRESENTATIVE OF OVERALL TRENCH LENGTH AND DEPTH.
- 2. PIPE SHALL BE VIDEOED BEFORE AND AFTER REPAIR IN THE SAME DIRECTION, AND VIDEOS SHALL BE PROVIDED TO ENGINEER. VIDEOS SHALL BE RECORDED IN A CLEAN PIPE WHILE NO WASTEWATER FLOW IS PRESENT (I.E. BYPASS IS IN PLACE).

ITEM	QUANTITY	UNITS
MH 63 TO MH 62 REPAIR	10	FEET
MH 103 TO MH 95 REPAIR	25	FEET
MH 89 TO MH 90 REPAIR	287.6	FEET
MH 67 TO MH 68 REPAIR	191.4	FEET
SERVICE CONNECTIONS REPLACE	3	EACH
SERVICE CONNECTIONS RESTORE	10	EACH
ASPHALT PATCHING	45	SY





2022 SANITARY SEWER REPAIRS HOLLY HILLS WATER AND SANITATION DISTRICT

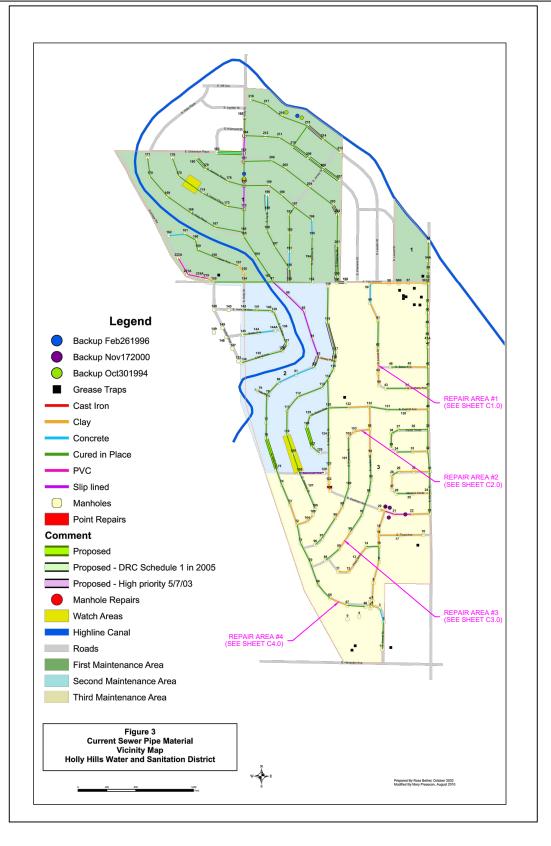
DENVER, COLORADO

STATUS: 100% DATE: 21 FEB 2022 BY: WAR

GENERAL NOTES 2

SHEET NUMBER

C_{0.3}



2022 SANITARY SEWER REPAIRS HOLLY HILLS WATER AND SANITATION DISTRICT DENVER, COLORADO

W2 Engineers, LLC 19255 West 84th Place Arvada, Colorado 80007

SEE SHEET C0.1 FOR NOTES

ARAPAHOE COUNTY CASE NO. EE22-###

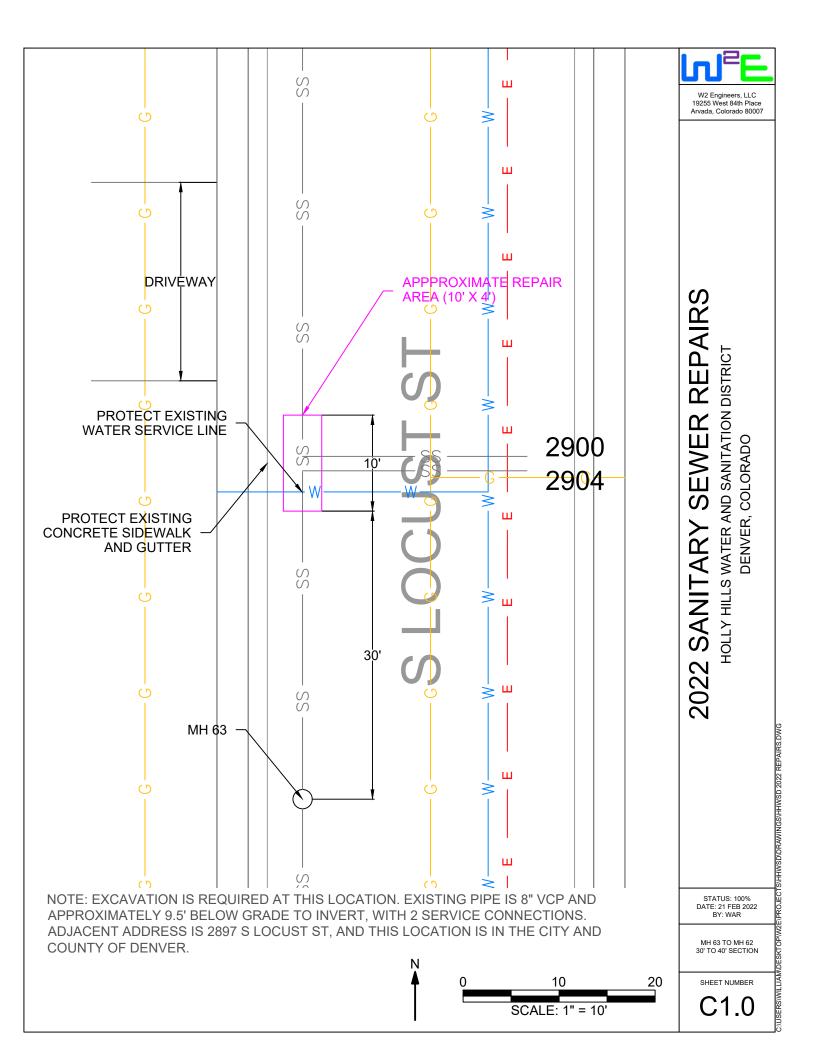



STATUS: 100% DATE: 21 FEB 2022 BY: WAR


VICINITY MAP

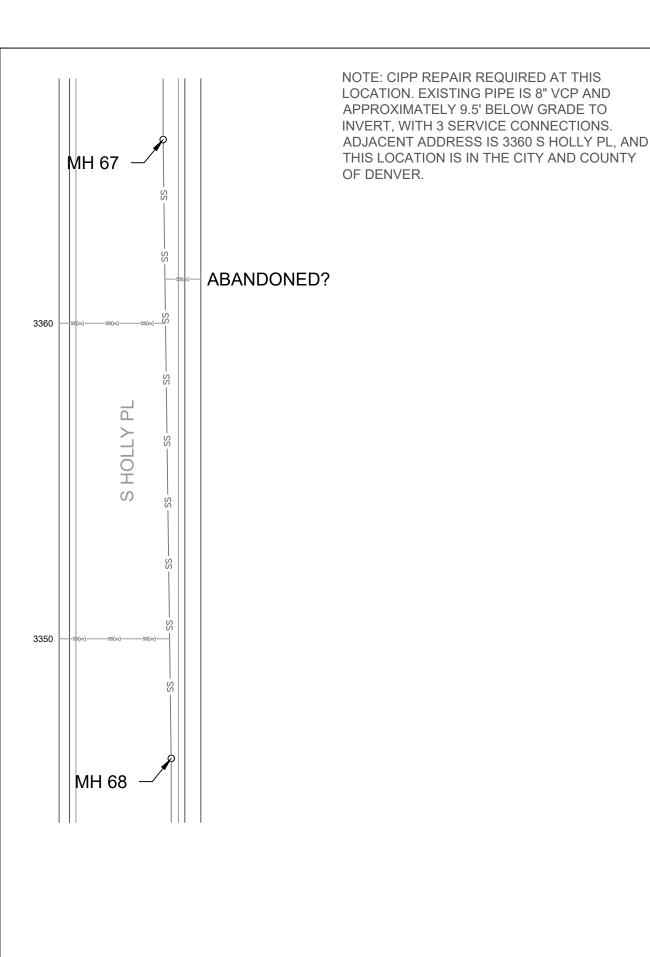
SHEET NUMBER

C_{0.4}











2022 SANITARY SEWER REPAIRS HOLLY HILLS WATER AND SANITATION DISTRICT DENVER, COLORADO

STATUS: 100% DATE: 21 FEB 2022 BY: WAR

MH 67 TO MH 68 191.4' SECTION

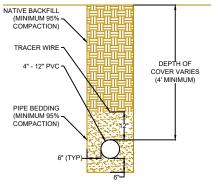
SHEET NUMBER

60

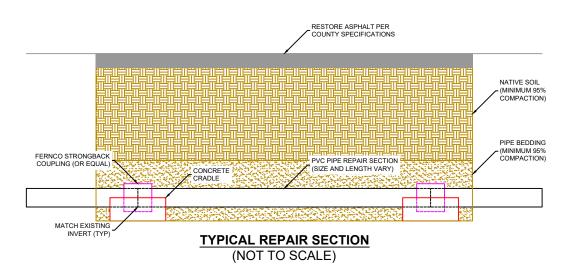
SCALE: 1" = 30'

C4.0





TYPICAL TRENCH SECTION (NOT TO SCALE)



NOTES: NATIVE SOIL, PIPE BEDDING, AND CONCRETE CRADLES MAY BE REPLACED WITH FLOWFILL. SERVICE WYES ALSO REQUIRE CONCRETE CRADLE.

SEE SHEET C0.3 FOR ADDITIONAL NOTES

STATUS: 100% DATE: 21 FEB 2022 BY: WAR :USERSIWILLIAMIDESKTOPIWZEIPROJECTSIHHWSDIDRAWINGSIHHWSD 2022 REPAIRS.DWG

DETAILS

SHEET NUMBER

C5.0

ARAPAHOE COUNTY CASE NO. EE22-### 2022 SANITARY SEWER REPAIRS HOLLY HILLS WATER AND SANITATION DISTRICT

DENVER, COLORADO



UTILITY LOCATE POTHOLE REPAIR PROCEDURE POLICY

Exploratory test holes or potholes made to determine location of existing utilities are needed for companies that want to bore cables or install other utilities in Arapahoe County in order to avoid damaging existing utilities.

Permitee shall use the following procedure:

The potholes in the pavement may be temporarily repaired, meeting all applicable safety requirements for not more than seven (7) days as per Arapahoe County permit "Terms and Conditions".

I Aenhal

All potholes in the pavement section shall be cored with a circular coring saw with a maximum diameter of ten inches (10"). The plug shall be removed carefully without damaging the saw cut edges of the asphalt.

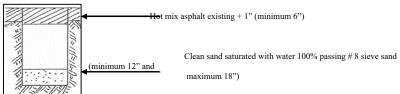
Larger exploratory holes will be reviewed on a case by case basis.

Potholes shall be backfilled with clean sand saturated with water 100% passing #8 sieve to one inch (1") below the existing thickness of the asphalt. Native material removed shall not be used to backfill the hole.

The pothole shall be patched with hot mix bituminous asphalt and compacted in a maximum of three (3) inch lifts using a pneumatic compactor (pogo stick) or equivalent compactor capable of fitting into the cored hole.

At Arapahoe County's discretion, localized infrared treatment may be required to blend the top mat of the asphalt together.





II. Concrete

Damaged concrete pavement shall be removed and replaced as a full panel section extending to the existing joints. Partial section replacement shall not be permitted.

Concrete removed adjacent to asphalt pavements shall be saw cut along the material interface prior to removal. The concrete shall then be removed carefully without damaging the saw cut edge of asphalt.

The concrete (Class P), reinforcing, doweling and other materials shall be in accordance with CDOT standards. New concrete should meet or exceed original pavement strength.

Weather protection shall be provided in compliance with the CDOT Standards Specification Section 601.

III. Native Soil

Potholes made in native soil should meet the compaction requirements in accordance with Chapter 8.2 of Arapahoe County Infrastructure Design and Construction Standards.

ULPR-1

REV. 12/27/06

2022 SANITARY SEWER REPAIRS HOLLY HILLS WATER AND SANITATION DISTRICT

DENVER, COLORADO

STATUS: 100% DATE: 21 FEB 2022 BY: WAR

ARAPAHOE COUNTY

SHEET NUMBER

C6.0



Any damaged landscaping, lawns, shrubbery, trees hedges, walls, fences, etc. shall be replaced or restored prior to seven days after the completion of the job at the contractors expense to the condition existing prior to the excavation.

Note:

Permitee is responsible for researching and locating all underground utility lines including storm sewer systems and related drainage facilities.

ULPR-2

REV. 12/27/06

2022 SANITARY SEWER REPAIRS HOLLY HILLS WATER AND SANITATION DISTRICT DENVER, COLORADO

STATUS: 100% DATE: 21 FEB 2022 BY: WAR

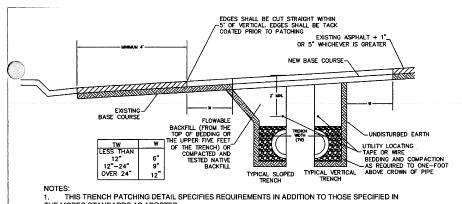
ARAPAHOE COUNTY DETAIL ULPR-2

SHEET NUMBER

C6.1

Arvada, Colorado 80007

2022 SANITARY SEWER REPAIRS HOLLY HILLS WATER AND SANITATION DISTRICT DENVER, COLORADO



- THE MGPEC STANDARDS AS ADOPTED.
- 2. ANY UTILITY INSTALLED WITHIN THE RIGHT-OF-WAY (ROW) OR EASEMENTS SHALL HAVE UTILITY LOCATING TAPE OR WIRE OVER THE TOP OF THE UTILITY LOCATED A MINIMUM OF 2-0° BELOW FINAL GRADE OR LOCATED ON UTILITY IF MINIMUM DEPTH CANNOT BE ACHIEVED
- A CONSTRUCTION TRAFFIC CONTROL PLAN SHALL BE SUBMITTED TO AND APPROVED BY ARAPAHOE COUNTY PRIOR TO ISSUANCE OF CONSTRUCTION PERMITS IN THE RIGHT-OF-WAY.
- TRENCH SHALL BE BRACED OR SHEETED AS NECESSARY FOR THE SAFETY OF THE WORKMEN AND PROTECTION OF OTHER UTILITIES OR STRUCTURES IN ACCORDANCE WITH APPLICABLE LOCAL, STATE AND FEDERAL SAFETY REGULATIONS.
- 5. THE TRENCH WIDTH SHALL BE CONFINED TO THOSE MINIMUM DIMENSIONS, WHICH WILL PERMIT PROPER INSTALLATION AND ACCEPTABLE PIPE LOADING, AS ESTABLISHED BY CURRENT ACCEPTABLE ENGINEERING PRACTICES.
- 6. EXISTING ASPHALT OR PAVEMENT SHALL BE CUT BACK A MINIMUM OF W (SEE ABOVE) BEYOND THE TRENCH LIMITS OR TO SOUND PAVEMENT WHICHEVER IS GREATER. IF ENCROACHMENT INTO THE OUTSIDE 4-FOOT ZONE OR IF AN ISLAND IS LOCATED INSIDE THE 4-FOOT ZONE, THE 4-FOOT ZONE SHALL BE INCLUDED IN THE REQUIRED PATCH.
- 7. BACKFILL SHALL MEET MGPEC STANDARDS, ITEM 18, SECTIONS 18.1, 18.2, 18.2.1, 18.2.2, 18.2.3 AND 18.2.4 EXCEPT WHERE THESE STANDARDS DICTATE OTHERWISE.
- 8. FULL DEPTH ASPHALT CAN BE USED AS AN ALTERNATIVE TO BASE COURSE. A RATION OF 3 INCHES OF BASE COURSE TO 1 INCH OF ASPHALT SHALL BE USED IN THE SUBSTITUTION.
- A TEMPORARY COLD-MIX PATCH, 4-INCHES IN DEPTH, WILL BE REQUIRED FOR ALL STREET CUTS IF A PERMANENT HOT-MIX ASPHALT PATCH CANNOT BE APPLIED FOR ANY REASON IMMEDIATELY FOLLOWING CONSTRUCTION.
- 10. THE TEMPORARY PATCH SHALL BE MAINTAINED UNTIL THE PERMANENT HOT-MIX ASPHALT PATCH IS APPLIED WITHIN A MAXIMUM OF 7 CALENDAR DAYS.
- COMPACTION TESTING RESULTS SHALL BE A MINIMUM OF 95% COMPACTION WITHIN THE LIMITS OF THE ROADWAY AND 90% WHEN OUTSIDE THE LIMITS OF THE ROADWAY.

Drawn By: SBW State hecked By: Approved By:

TRENCH PATCHING DETAIL

Issued: <u>5/10/05</u>

Revised: 8/31/06

Drawing Number: SP. 18

> STATUS: 100% DATE: 21 FEB 2022 BY: WAR

LIAMIDESKTOPIWZEIPROJECTSIHHWSDIDRAWINGSIHHWSD 2022 REPAIRS.DWC

ARAPAHOE COUNTY TRENCH PATCHING DETAIL

SHEET NUMBER

C6.2